State Control Centre - Situation Report 1800 hours - Wednesday, February 12, 2014



Purpose

This document provides an overview of activity (readiness and response) for the Victorian Emergency Services. The significant incidents listed are those that have political, economic, social and environmental impacts for the community, agencies and / or the state.

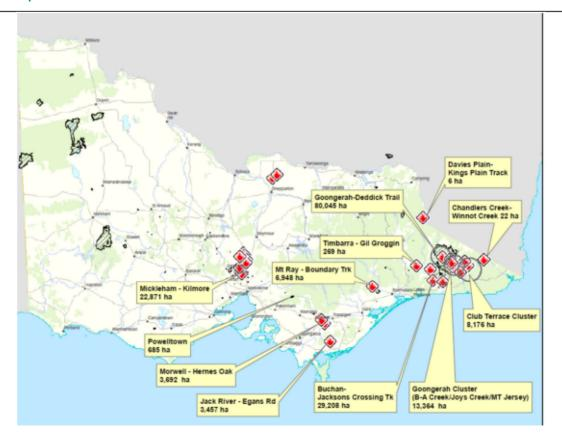
State Overview

- 17 significant going bushfires and grass/scrub fires as at 1700 hours
- Initial impact assessment has confirmed 34 houses destroyed since Saturday, with assessments continuing when safe to access burnt areas
- · Regional mutual support arrangements remain in place for IMTs, strike teams and task forces
- Personnel from New South Wales, Queensland and New Zealand are continuing to assist Victorian fire services across the state in fire-fighting, operational support and liaison roles.
- Current road closures can be found on the following at http://traffic.vicroads.vic.gov.au/
- Current relief centres open can be found at http://www.recovery.vic.gov.au/victorian-bushfires-2014/people-and-community-support/recovery-centres
- Current school closures and bus service cancellations/alterations can be found at http://www.education.vic.gov.au/about/programs/health/pages/closures.aspx

BoM

Areas of smoke haze particularly over southern and eastern Victoria. Early morning fog patches over Gippsland. A mostly cloudy day with scattered showers developing over north-west, but only isolated showers elsewhere. Isolated thunderstorms possible over the far north-west during the evening. Mild near the coast, but warmer inland. Generally light winds in the east but moderate to locally fresh east to south-easterly winds developing across western Victoria.

State Map



Current Warnings and Community Information

Calls to VBIL – 1700 hours to 1700hrs today	3273	Notes:	Nil
---	------	--------	-----

Current VICSES Warnings at 1700hrs	0
------------------------------------	---

Fire Agency Warnings from 1700 hrs yesterday to 1700 hrs today				
Advice messages	28	Watch and Act messages	9	
Emergency Warning messages	0	Emergency Alert messages	0	
Recommendation to evacuate	0	SEWS	0	
Community Meetings from 0000 hours to 1700 hrs today				
Planned	4	Conducted	4	

Significant Incidents

Fire sizes have been sourced from eMap and may have reduced or increased due to updated mapping data (observations are correct as at 1700hrs).

GIPPSLAND

ORBOST ICC

Orbost fires 127,746 ha

- Observations indicate several fires in East Gippsland have joined.
- These fires are:
 - Buchan Jacksons Crossing Track;
 - o Goongerah Deddick Trail;
 - o Goongerah Joys Creek; and
 - o Goongerah Mt Jersey.
- Goongerah BA Creek has not yet joined but is being reported here with the joined fires.
- Work is being done to reflect this in reporting and public information sources.
- The focus across these fires today has been:
 - o strengthening control lines in preparation for back-burning;
 - o back-burning where possible;
 - o dealing with spot fires outside control lines;
 - $\circ\;$ dealing with hazardous trees; and
 - \circ working to reopen roads.

Club Terrace Cluster

- 8,176ha combined 3 GOING fires within this cluster: Goolengook River; Combienbar Misery Spur; and Combienbar –
 Errinundra River.
- Fires have not moved much in past few days.
- Crews have been patrolling and blacking out where required.

Chandlers Creek - Winnot Creek

- 22 ha GOING- 10KM NNE of Chandlers Creek.
- No change to fire behaviour has been reported.

BAIRNSDALE ICC

Mt Ray - Boundary Tk

6,948ha GOING - Stockdale

- No significant change has been reported.
- · Crews have been dealing with hazardous trees, patrolling and blacking out where required.
- Rapid impact assessment and animal health teams have been on ground.

Timbarra – Gil Groggin 269ha GOING

- No significant change has been reported.
- Crews are completing control lines and preparing to commence back-burning operations.

TRARALGON ICC

Morwell - Hernes Oak 3,692ha GOING

- No significant change in fire behaviour reported.
- Crews will continue to patrol and black out where required; the number of hotspots being treated is reducing.
- Crews are working to clear trees and re-open roads.
- A separate ICC (Hazelwood) has been set up to manage the Hazelwood and Yallourn Open Cut Mine fires.

Jack River - Egans Road Madalya

2km north of Staceys Bridge

3,457ha - GOING

- Fire has been active on the northern edge.
- Due to sea breezes, the area of concern was north-west edge.
- · Crews continued to patrol and black out where required.
- Some very steep sections may make the final construction line difficult.

HAZLEWOOD ICC

Latrobe Valley Coal Mine

- A separate Incident Management Team has been set up at the Hazelwood Mine, which is managing the areas within the Hazelwood Mine site and the Yallourn Mine site.
- The fire in the Hazelwood coal mine fire will burn for up to a month, which has significant long-term implications for the community.
- Fire is burning within the Hazelwood mine site; operations are focusing on containment lines and asset protection. Multi agency response with support from aircraft.
- The first priority of the management of this incident is the health and welfare of agency personnel. A range of actions have been taken to manage the health of crews in the mine sites, including health monitoring and carbon dioxide monitoring. The second priority is the protection of critical assets within the mine sites that support the ongoing mining operations. The third priority is to protect the working face of the mine from further fire.
- Both mines are currently producing power at normal levels. At this stage, there are no reports of service outages that would indicate impact on significant infrastructure.

HUME

SEYMOUR ICC

Mickleham - Kilmore

22,871ha - GOING

- Fire activity varies across the fire ground, with isolated pockets still burning
- Northern Division: crews continue to conduct hazardous tree assessments and consolidate containment lines. The priority is to reopen the Lancefield-Kilmore Road later this evening
- Western Division: crews continue to consolidate containment lines, assess and treat hazardous trees and mop up and black out where required.
- Southern Division: fairly quiet, crews are continuing to patrol and black out where necessary. All roads in the vicinity have reopened
- Livestock assessments are underway through Southern Division and will move north as access becomes available. Culture heritage values are being assessed and mapped. Wildlife Rescue Crews are expected to work in the area tomorrow.

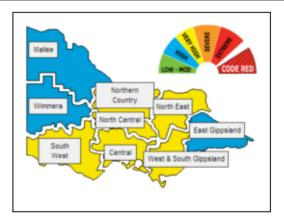
EASTERN METRO

WOORI YALLOCK ICC

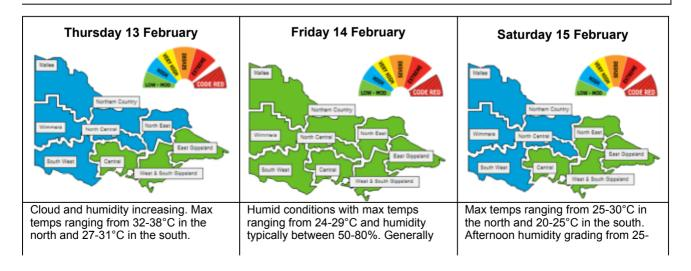
Powelltown – Learmonth Creek Road 685ha – CONTAINED 8km SE of Powelltown

- Fire has remained within containment lines and is now contained.
- Crews will continue to patrol and black out where required.
- Please note the increase in fire area is due to improved mapping data, not fire behaviour.

Current Fire Danger Ratings



Fire Danger Rating and Weather Forecast




Afternoon humidity grading from 20-30% in the north to 30-50% in the south and west. Generally light winds inland and afternoon coastal seabreezes.

light winds.

40% in the north to 40-60% in the south. Fresh south to south-westerly airflow.

Severe Weather Outlook (Issued Tuesdays and Fridays)



Occupational Health and Safety Considerations

Workplace health and safety continues to be a priority and is reinforced with Incident and Regional Controllers and during daily briefings.

- Due to fire ground activity there is continued risk of trees and tree limbs falling on the fire ground.
- IMT's are to ensure that:
 - o Hazardous tree stands are identified;
 - Weather or wind changes are constantly and frequently communicated to the fire ground to enable fire fighters / personnel to access safe areas in time;
 - Consideration is given to using air attack and heavy plant machinery which is fitted with 'fall on' and 'rollover' protection; and
 - Safe fall back areas on the fire ground are identified.
- Fatigue and heat related illness and exhaustion.
- Working around transmission lines.
- Increased insect activity and risk of bee stings due to increasing temperature.
- Smouldering logs and checking for hotspots.
- Driving hazards.

SCC Arrangements for today

SCC Activation Level Tier 3 (Red)				
State Fire Controller	Craig Lapsley	CFA Agency Commander	Alan Ellis	
Deputy State Controller	Peter Rau	DEPI Agency Commander	Andrew Graystone	
State SES Controller	Trevor White	MFB Agency Commander	Adam Dalrymple	
SCC Duty Manager	Steve Riley	SES Agency Commander	Duncan Given	

Authorisation

Page 6 of 6

Time:					
NOTE:	A signed copy of this document is retained at the State Control Centre.				